

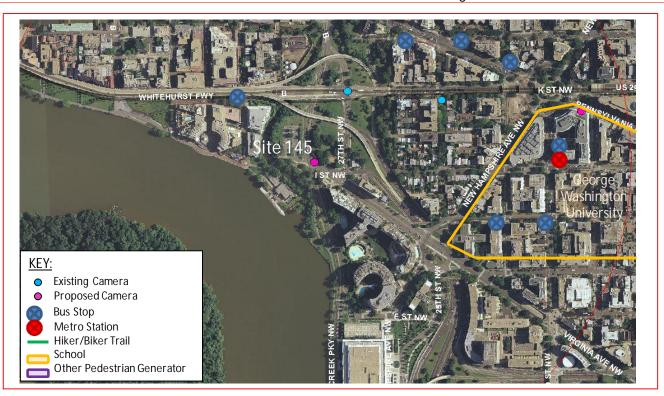


Speed Limit and Safety Nexus Studies for Automated Enforcement Locations in the District of Columbia

Rock Creek Parkway NW 0.2 Miles South of Virginia Avenue

Study	/ Area	and	Location
Judy	/ I Cu	unu	Locution

District	PSA	Ward	ANC	Phase	Description
2	207	2	2A	Proposed	Rock Creek Parkway Northbound Northwest, 0.2
					Miles South of Virginia Avenue



This *proposed* speed camera location will be located in Ward 2 on Rock Creek Parkway 0.2 miles south of Virginia Avenue in the northbound direction. Rock Creek Parkway runs between Calvert Street Northwest to the north and Ohio Drive Southwest to the south. The posted speed limit is 25 MPH.

W2 - 115








Rock Creek Parkway NW 0.2 Miles South of Virginia Avenue

Field Assessment Summary

Rock Creek Parkway is assumed to run in the north-south direction, and is classified as a principal arterial. Rock Creek Parkway has two travel lanes in each direction. This site has the following characteristics:

- There is a concrete median with curb, gutter, and drainage inlets.
- The existing pavement is in good condition.
- There is one school in this area: George Washington University. •
- There are multiple bus stops and one Metrorail station in the area.
- Rock Creek Park Trail runs along the west side of Rock Creek Parkway.



W2 - 116



District Department of Transportation

Rock Creek Parkway NW 0.2 Miles South of Virginia Avenue



Speed Data Analysis

Posted Speed Limit (MPH)	25
Mean Speed (MPH)	26
85th Percentile Speed (MPH)	35
10 MPH Pace Speed (MPH)	26-35
ADT	10,547

The mean speed and the 85th percentile speed are both higher than the posted speed limit. The 85th speed is 10 MPH higher than the posted speed limit.

Crash Data Analysis

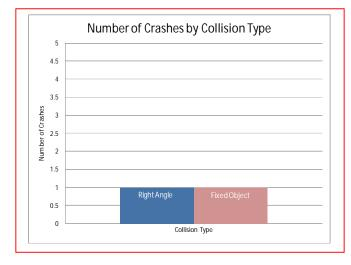
From the Accident Summary Report provided for the dates between January 1, 2010 and December 31, 2012, there were a total of two crashes at this location. A breakdown of number of crashes by collision type can be found in the chart on the next page. One crash was a right angle crash and the other was a fixed object crash.





Rock Creek Parkway NW 0.2 Miles South of Virginia Avenue

S	Severity Weather					Surface	condit	ion	Light Condition			
Total	2											
Fatal	0	0.0%	Clear	1	50.0%	Dry	1	50.0%	Day	2	100.0%	
Injury	0	0.0%	Rain	1	50.0%	Wet	1	50.0%	Night	0	0.0%	
Тахі	1	50.0%	Fog/Mist	0	0.0%	Snow/Ice	0	0.0%				
Bus	0	0.0%										



Safety Nexus

This site presents the following safety considerations which may establish a nexus between the speed camera and traffic safety:

- 1. Speed Data The 85th percentile speed is much higher than the posted speed limit at this location.
- 2. Crash Data The crash data analysis shows a low number of crashes at this location.
- 3. Field Assessment The following site characteristics suggest a need for a safer travel environment:
 - a. There is one school in this area: George Washington University.
 - b. There are multiple bus stops and one Metrorail station in the area which generate pedestrian activity.
 - c. Rock Creek Park Trail runs along the west side of Rock Creek Parkway which generates pedestrian and bicycle activity.

Although the crash data analysis showed a low number of crashes at this location, due to the speed data analysis, the specific site characteristics, and pedestrian generators, there is a nexus between traffic safety and the speed camera at this location.

SAMMAT ENGINEERING SERVICES, LLC

1515 RISING RIDGE ROAD MOUNT AIRY, MD 21771

www.sammateng.com

Rock Creek Pky NB NW .2 mi s/o Virginia Ave Speed

NB															
Start	1	16	21	26	31	36	41	46	51	56	61	66	71	76	
Time	15	20	25	30	35	40	45	50	55	60	65	70	75	999	Total
11/05/13	*	*	*	*	*	*	*	*	*	*	*	*	*	*	*
01:00	*	*	*	*	*	*	*	*	*	*	*	*	*	*	*
02:00	*	*	*	*	*	*	*	*	*	*	*	*	*	*	*
03:00	*	*	*	*	*	*	*	*	*	*	*	*	*	*	*
04:00	0	0	2	26	43	54	23	9	4	0	0	0	0	0	161
05:00	11	1	5	62	111	129	89	26	5	2	0	0	0	0	441
06:00	6	1	9	80	74	80	31	14	1	2	0	0	0	0	298
07:00	0	2	4	1	4	1	0	0	0	0	0	0	0	0	12
08:00	1	0	2	4	6	0	0	0	0	0	0	0	0	0	13
09:00	81	56	116	104	54	24	1	1	0	0	0	0	0	0	437
10:00	41	42	122	254	209	111	32	6	2	0	0	0	0	0	819
11:00	68	61	119	222	246	77	26	4	0	0	0	0	0	0	823
12 PM	61	51	128	271	208	66	28	3	0	0	0	0	0	0	816
13:00	79	75	170	226	201	70	14	0	0	0	0	0	0	0	835
14:00	125	111	192	237	159	57	11	3	1	0	0	0	0	0	896
15:00	213	157	223	206	118	27	5	0	0	0	0	0	0	0	949
16:00	0	1	17	43	28	9	2	0	0	0	0	0	0	0	100
17:00	1	3	24	77	50	11	4	0	0	0	0	0	0	0	170
18:00	338	95	22	18	12	2	0	1	0	0	0	0	0	0	488
19:00	106	106	161	198	170	78	22	3	0	0	0	0	0	0	844
20:00	21	29	88	193	246	115	36	3	0	0	0	0	0	0	731
21:00	11	9	53	159	219	106	34	4	1	0	0	0	0	0	596
22:00	24	19	84	183	200	101	34	2	0	0	0	0	0	0	647
23:00	1	1	9	47	81	76	15	3	2	0	1	0	0	0	236
Total	1188	820	1550	2611	2439	1194	407	82	16	4	1	0	0	0	10312

15th Percentile : 50th Percentile : 85th Percentile : 95th Percentile :	11 MPH 26 MPH 35 MPH 40 MPH
Mean Speed(Average) :	25 MPH
10 MPH Pace Speed :	25-34 MPH
Number in Pace :	4223
Percent in Pace :	41.0%
Number of Vehicles > 25 MPH :	5854
Percent of Vehicles > 25 MPH :	56.8%

Daily

SAMMAT ENGINEERING SERVICES, LLC

1515 RISING RIDGE ROAD MOUNT AIRY, MD 21771

www.sammateng.com

Rock Creek Pky NB NW .2 mi s/o Virginia Ave Speed

NB															
Start	1	16	21	26	31	36	41	46	51	56	61	66	71	76	
Time	15	20	25	30	35	40	45	50	55	60	65	70	75	999	Total
11/06/13	1	0	6	25	36	32	4	0	0	0	0	0	0	0	104
01:00	0	0	1	6	20	15	5	1	0	0	0	0	0	0	48
02:00	0	0	1	7	9	6	6	2	0	0	2	2	0	0	35
03:00	1	0	3	8	17	12	5	2	0	0	0	0	0	0	48
04:00	*	*	*	*	*	*	*	*	*	*	*	*	*	*	*
05:00	*	*	*	*	*	*	*	*	*	*	*	*	*	*	*
06:00	*	*	*	*	*	*	*	*	*	*	*	*	*	*	*
07:00	*	*	*	*	*	*	*	*	*	*	*	*	*	*	*
08:00	*	*	*	*	*	*	*	*	*	*	*	*	*	*	*
09:00	*	*	*	*	*	*	*	*	*	*	*	*	*	*	*
10:00	*	*	*	*	*	*	*	*	*	*	*	*	*	*	
11:00	*	*	*	*	*	*	*	*	*	*	*	*	*	*	*
12 PM	*	*	*	*	*	*	*	*	*	*	*	*	*	*	*
13:00	*	*	*	*	*	*	*	*	*	*	*	*	*	*	*
14:00	*	*	*	*	*	*	*	*	*	*	*	*	*	*	*
15:00	*	*	*	*	*	*	*	*	*	*	*	*	*	*	*
16:00 17:00	*	*	*	*	*	*	*	*	*	*	*	*	*	*	*
18:00	*	*	*	*	*	*	*	*	*	*	*	*	*	*	*
19:00	*	*	*	*	*	*	*	*	*	*	*	*	*	*	*
20:00	*	*	*	*	*	*	*	*	*	*	*	*	*	*	*
21:00	*	*	*	*	*	*	*	*	*	*	*	*	*	*	*
22:00	*	*	*	*	*	*	*	*	*	*	*	*	*	*	*
23:00	*	*	*	*	*	*	*	*	*	*	*	*	*	*	*
Total	2	0	11	46	82	65	20	5	0	0	2	2	0	0	235
Daily			50th P 85th P 95th P an Speed(/ MPH Pac Number Percen Vehicles >	ce Speed : r in Pace : t in Pace : 25 MPH :		27 MPH 33 MPH 39 MPH 43 MPH 34 MPH 39 MPH 139 59.1% 216 92.1%									
Grand Total	1190	820	1561	2657	2521	1259	427	87	16	4	3	2	0	0	10547
Overall			50th P 85th P 95th P an Speed(/ 0 MPH Pac Number Percen Vehicles >	t in Pace : 25 MPH :		11 MPH 26 MPH 35 MPH 40 MPH 26 MPH 435 MPH 4335 41.1% 6062 57.5%									

SAMMAT ENGINEERING SERVICES, LLC

1515 RISING RIDGE ROAD MOUNT AIRY, MD 21771

www.sammateng.com

Rock Creek Pky NB NW .2 mi s/o Virginia Ave Volume

Start	Tue	05-Nov-13	Wed	06-Nov-13	Thu	07-Nov-13	Daily Av	
Time	A.M.	P.M.	A.M.	P.M.	A.M.	P.M.	A.M.	P.M.
12:00	*	215	40	*	*	*	40	21
12:15	*	195	21	*	*	*	21	19
12:30	*	216	21	*	*	*	21	21
12:45	*	190	22	*	*	*	22	19
01:00	*	192	13	*	*	*	13	19
01:15	*	185	16	*	*	*	16	18
01:30	*	230	10	*	*	*	10	23
01:45	*	228	9	*	*	*	9	22
02:00	*	202	4	*	*	*	4	20
02:15	*	224	13	*	*	*	13	22
02:10	*	259	8	*	*	*	8	25
02:45	*	211	10	*	*	*	10	23
02.45	*	213	11	*	*	*	11	21
03:15	*	246	8	*	*	*	11	24
03:15				*	*	*	8	
03:30	*	272	14	*	*	*	14	27
03:45		218	15		*		15	21
04:00	19	27	*	*	*	*	19 22	2
04:15	22	18					22	1
04:30	45	22	*	*	*	*	45	22
04:45	75	33	*	*	*	*	75	33
05:00	91	46	*	*	*	*	91	46
05:15	97	41	*	*	*	*	97	4
05:30	134	42	*	*	*	*	134	42
05:45	119	41	*	*	*	*	119	4
06:00	145	51	*	*	*	*	145	5
06:15	138	142	*	*	*	*	138	142
06:30	14	156	*	*	*	*	14	15
06:45	1	139	*	*	*	*	1	13
07:00	7	205	*	*	*	*	7	20
07:15	3	249	*	*	*	*	3	24
07:30	0	212	*	*	*	*	0	21
07:45	2	178	*	*	*	*	2	17
08:00	3	183	*	*	*	*	3	18
08:15	3 5	182	*	*	*	*	3 5	18
08:30	4	193	*	*	*	*	4	19
08:45	1	173	*	*	*	*	1	17
09:00	9	169	*	*	*	*	9	16
09:15	11	150	*	*	*	*	11	15
09:30	187	128	*	*	*	*	187	12
09:45	230	149	*	*	*	*	230	14
10:00	213	202	*	*	*	*	213	20
10:15	213	182	*	*	*	*	213	18
10.15	199	140	*	*	*	*	199	10
10:30		148	*	*	*	*		14
10:45	196	115	*	*	*	*	196	11
11:00	211	84				*	211	8
11:15	196	69	*	*	*		196	6
11:30	206	53	*		*	*	206	5
11:45	210	30	*	*	*	*	210	3
Total	3004	7308	235	0	0	0	3239	730
Combined Total	103	12	23	35	C)	10547	,
Peak	09:45	03:00	12:00				09:45	03:0
Vol.	853	949	104				853	949
P.H.F.	0.927	0.872	0.650				0.927	0.87
	0.021	ADT 10,547	AADT 10,547	_			0.021	0.011

DC Department of Transportation - Traffic Accident Reporting and Analysis System

Accident Summary Report (R-8)

	EK & POTON om 01/01/201		(,NW From VIRGIN		,NW TO F ST,NW Rahul Jain	Prepared Da	ate:	9/15/2013
Total Number of Accident:	511 0 1/0 1/20	2	Collision Type	#ACC		Collision Type	#AC	
Total Number of Fatalities:		0	Right Angle:	1	50.0%	Fixed Object:	1	50.0%
Total Number of Injuries:		0	Left Turn:	0	0.0%	Ran Off Road:	0	0.0%
Total Number of Disabling Inj	uries:	0	Right Turn:	0	0.0%	Ped. Involved:	0	0.0%
Total Number of NonDisabling		0	Rear End:	0	0.0%	Backing:	0	0.0%
Total Number of Pedestrians		0	Side Swiped:	0	0.0%	Non Collision:	0	0.0%
Total Number of Bicycles Invo		0	Head On:	0	0.0%	Under/Over Ride	: 0	0.0%
Total Number of Motorcycles	Involved:	0	Parked:	0	0.0%	Unspecified:	0	0.0%
Time of Day	#ACC	%)		Day o fweek	#A0	c	%
07:30 ~ 09:30:	0	0.0%	,		Sunday:	1		50.0%
09:30 ~ 11:30:	0	0.0%	,		Monday:	0		0.0%
11:30 ~ 13:30:	0	0.0%	,		Tuesday:	0		0.0%
13:30 ~ 16:00:	0	0.0%	,		Wednesday:	1		50.0%
16:00 ~18:30:	1	50.0%	,		Thursday:	0		0.0%
18:30 ~ 07:30:	1	50.0%	,		Friday:	0		0.0%
Unspecified:	0	0.0%)		Saturday:	0		0.0%
Weather Condition	#ACC	%)		Surface Conditio	n #AC	c	%
Clear:	1	50.0%)		Dry:	1		50.0%
Rain:	1	50.0%			Wet:	1		50.0%
Snow:	0	0.0%)		Snow/Ice:	0		0.0%
Sleet/Hail:	0	0.0%)		Slush:	0		0.0%
Fog/Mist:	0	0.0%			Water/Sand:	0		0.0%
Crosswind/Blowing Sand:	0	0.0%			Repairing:	0		0.0%
Unspecified:	0	0.0%)		Unspecified:	0		0.0%
Type of Vehicle	#VEH	%	,		Accident Severity	/ Туре #АС	c	%
Passenger Car:	2	66.7%			Fatal Collision:	0		0.0%
Bus:	0	0.0%			Injury Collision:	0		0.0%
Truck:	0	0.0%			PDO Collision:	2		100.0%
Taxi:	1	33.3%	,		Linkt Condition	# .	~~	%
Minivan:	0	0.0%			Light Condition	#AC		
Police/Emergency Vehicle:	0	0.0%			Daylight: Dawn/Dusk:	2 0		100.0% 0.0%
Motorcycle/Moped:	0	0.0%				0		0.0%
Bicycle:	0	0.0%			Dark(Lighted):			0.0%
Fixed Object:	0	0.0%			Dark(Not Lighted): Dark(Unknown Lig			0.0%
Unspecified:	0	0.0%)		Unspecified:	0 (internet).		0.0%
Contributing Factor	#VEH	%			Pedestrian Action	ns #A0	20	%
Driver: Speed:	0	0.0%			In Crosswalk with			0.0%
Driver: Alcohol/Drug:	0	0.0%			In Crosswalk again	-		0.0%
Driver: Electronic Device:	0	0.0%			In Crosswalk no S	-		0.0%
Driver: Others:	2	66.7%			In Unmarked Cros	•		0.0%
Vehicle:	0	0.0%			Not in Crosswalk:	3waik. 0		0.0%
	~	0.070				0		
Roadway:	0	0.0%			From Between Pa	rked Cars: 0		0.0%

1 Records are not approved as of 9/15/2013 10:11:35 PM